IMC216 travel info – final version d.d. 24 may 2016.

The address of the hostel is:

Herenweg 118,1935 AJ Egmond, stayokay.com

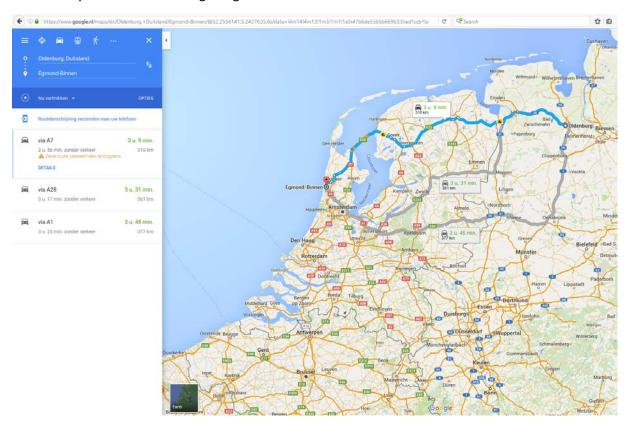
Below you find some maps to travel to the IMC-2016 if entering the Netherlands using the main highway's.

By car to the IMC-2016. The conference location is fairly easily to find. There are motorways nearly all the way to the IMC. Best is using your navigation system and set it to "Stayokay Egmond".

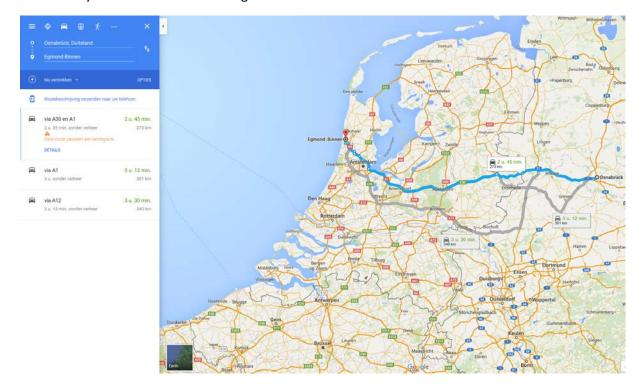
By car leaving the IMC-2016:

Because there is enough interest in the option of using a shuttle bus to Amsterdam Airport on Sunday, we arranged this. The bus leaves the Stayokay in Egmond on 5 June at 14.30. It will arrive at Amsterdam Airport around 15.30. The fee for the bus ride is 10 euros, please pay this fee in cash at departure of the bus. Please have this ready in cash, if possible in appropriate amount as we won't have enough change for 20 and 50 euro bills for everyone.

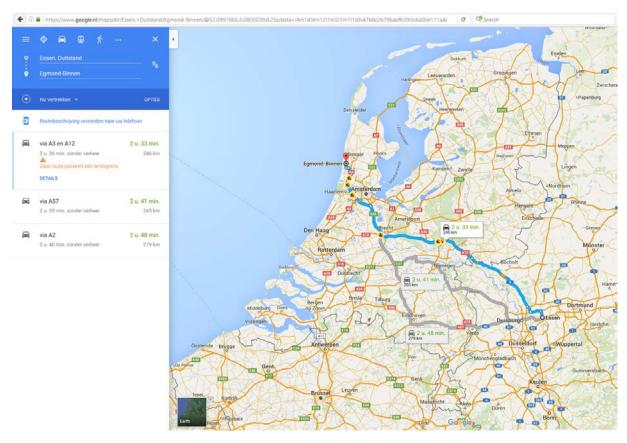
IMC2016 by Car from Oldenburg to Egmond binnen:



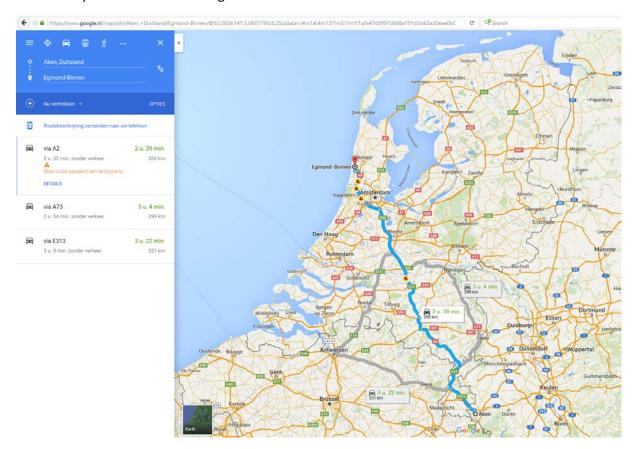
IMC2016 by Car from Osnabruck to Egmond binnen:



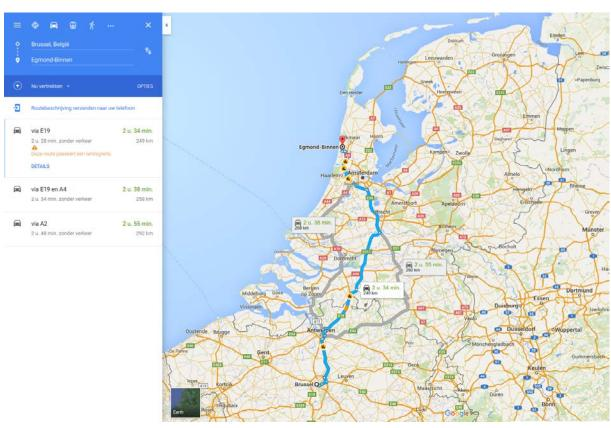
IMC2016 by Car from Essen to Egmond-binnen:



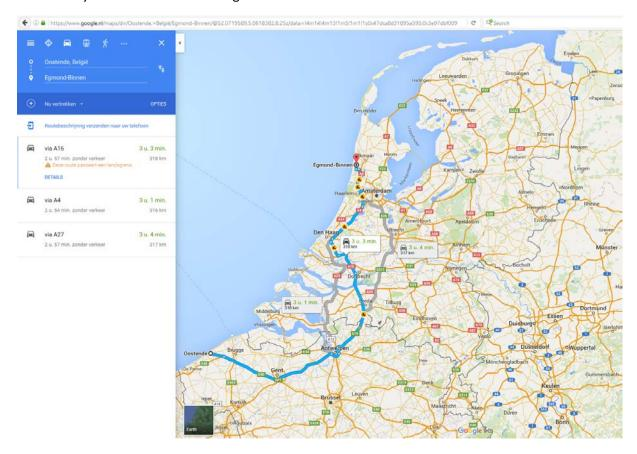
IMC2016 by Car from Aachen to Egmond binnen:



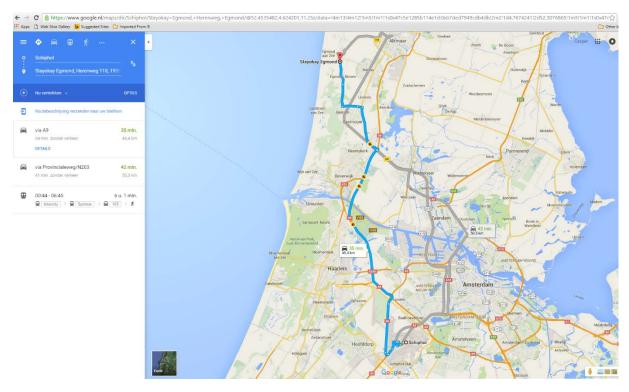
IMC2016 by Car from Brussels to Egmond binnen:



IMC2016 by Car from Oostende to Egmond binnen:



IMC2016 by Car from Schiphol to Stayokay:



Traveling to the IMC-2016 by taxi from Schiphol Amsterdam airport to the IMC-2016:

After you arrived at Schiphol Amsterdam airport you have to find your way to the taxi's:




Follow these signs on the floor which will lead you to the official taxi stand only!



Go to your left to leave the main building:



Walk straight ahead and you find the place to be:



Please note this on official taxi's:



Most if not all taxidrivers speak English so first inform on the price to bring you to the IMC-2016 hostel. Try to find other participants too. Perhaps it is possible to arrange a bus together.

Traveling to the IMC-2016 by train.

After arrival on Schiphol Amsterdam Airport first find your way to the trainstation which id coupled to the airport.

Just follow these signs:



Then follow these signs:





Now find this ticketpoints:

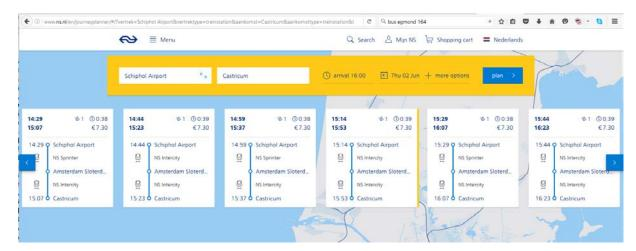


Note the infopanels above which tells you on the destination of trains:

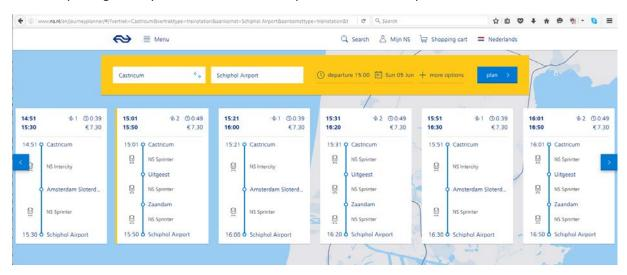


But probably the Dutch railway system is too complex to understand for foreigners so it proves to be best to ask the people at the desk you are for a train to Castricum. They will tell you the platform at which the train leaves.

Here are some trains departing from Schiphol Amsterdam Airport trainstation to Castricum:



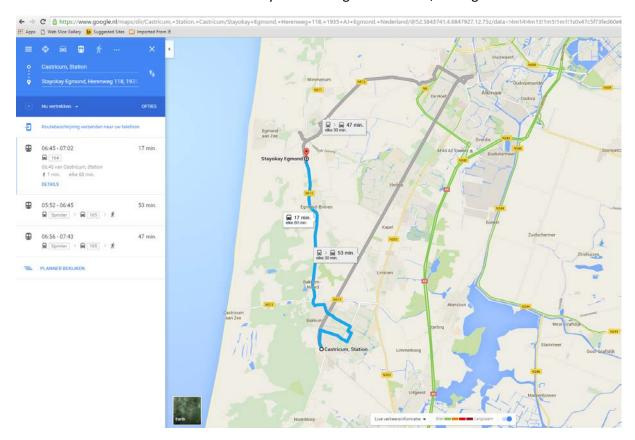
Trains departing Sunday from Castricum to Schiphol Amsterdam Airport:



To go for the hostel you have to travel by bus from Castricum to Egmond-binnen:

Note you have to pay the busdriver in Euro's so please be sure to get this currency from the ATM-machines at the airport!

This is the busroute from Castricum railwaystation to Egmond-binnen, Rinnegommerlaan:

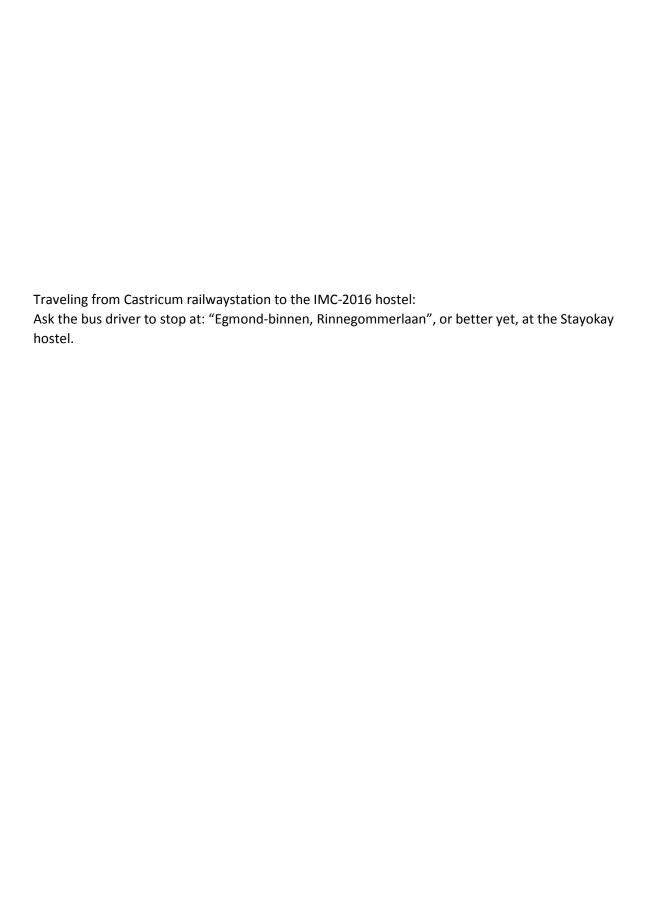


Note (1): it is possible too to go by train to Alkmaar and then take bus 165.

Another stop is Heiloo which is between Castricum and Alkmaar.

To have things not to complicated for you we decided to detail only the route to and from Castricum.

Note (2): there are no direct trains from Sc hiphol Amsterdam Airpoirt to Castricum. You should switch trains at Amsterdam – Sloterdijk railwaystation! It depends on the departuretime which platform you arrive on at Amsterdam Sloterdijk. Please ask the railway people where the train to direction Castricum (Alkmaar) departs!



Castricum

†	Castricum, Station	13:46	14:46	15:46	16:45	17:45
+	Castricum, Mient	13:48	14:48	15:48	16:47	17:47
	Castricum, Prinses Beatrixstraat	13:49	14:49	15:49	16:48	17:48
+	Castricum, Dorpsstraat	13:50	14:50	15:50	16:49	17:49
	Castricum, Geesterduin	13:51	14:51	15:51	16:50	17:50
· ·	Castricum, Handelstraat	13:52	14:52	15:52	16:51	17:51
	Castricum, Adm. de Ruyterlaan	13:53	14:53	15:53	16:52	17:52
•	Castricum, De Santmark	13:54	14:54	15:54	16:53	17:53
•	Bakkum, Wouterland	13:54	14:54	15:54	16:53	17:53
•	Bakkum, Van Bergenlaan	13:55	14:55	15:55	16:54	17:54
	Bakkum, Heereweg	13:55	14:55	15:55	16:54	17:54
	Bakkum, Haagscheweg	13:55	14:55	15:55	16:54	17:54
+	Bakkum, Noorderstraat	13:56	14:56	15:56	16:55	17:55
	Bakkum, Landpad Noord	13:58	14:58	15:58	16:57	17:57
•	Egmond-Binnen, Laan van Rozen	13:59	14:59	15:59	16:58	17:58
•	Egmond-Binnen, Randweg	14:00	15:00	16:00	16:59	17:59
	Egmond-Binnen, St. Liobastichting	14:01	15:01	16:01	17:00	18:00
+	Egmond-Binnen, Rinnegommerlaan	14:03	15:03	16:03	17:02	18:02

Traveling form the hostel to Castricum railway station:

+	Egmond-Binnen, Rinnegommerlaan	11:29	12:29	13:29	14:29	15:29
+	Egmond-Binnen, St. Liobastichting	11:30	12:30	13:30	14:30	15:30
+	Egmond-Binnen, Randweg	11:31	12:31	13:31	14:31	15:31
+	Egmond-Binnen, Laan van Rozen	11:33	12:33	13:33	14:33	15:33
	Bakkum, Landpad Noord	11:33	12:33	13:33	14:33	15:33
•	Bakkum, Noorderstraat	11:35	12:35	13:35	14:35	15:35
\	Bakkum, Haagscheweg	11:36	12:36	13:36	14:36	15:36
· ·	Bakkum, Heereweg	11:37	12:37	13:37	14:37	15:37
+	Bakkum, Van Bergenlaan	11:38	12:38	13:38	14:38	15:38
\	Bakkum, Wouterland	11:38	12:38	13:38	14:38	15:38
+	Castricum, De Santmark	11:39	12:39	13:39	14:39	15:39
\	Castricum, Kleibroek	11:40	12:40	13:40	14:40	15:40
+	Castricum, Koning Willemstraat	11:41	12:41	13:41	14:41	15:41
•	Castricum, Mient	11:43	12:43	13:43	14:43	15:43
+	Castricum, Station	11:45	12:45	13:45	14:45	15:45

-

